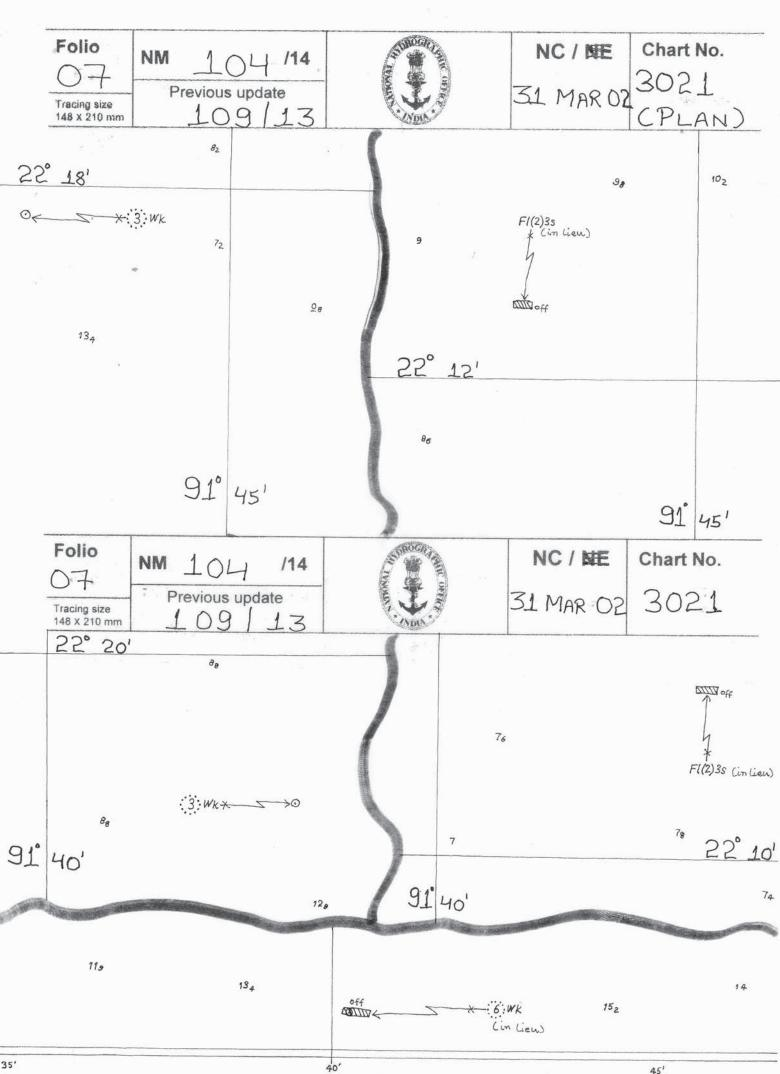
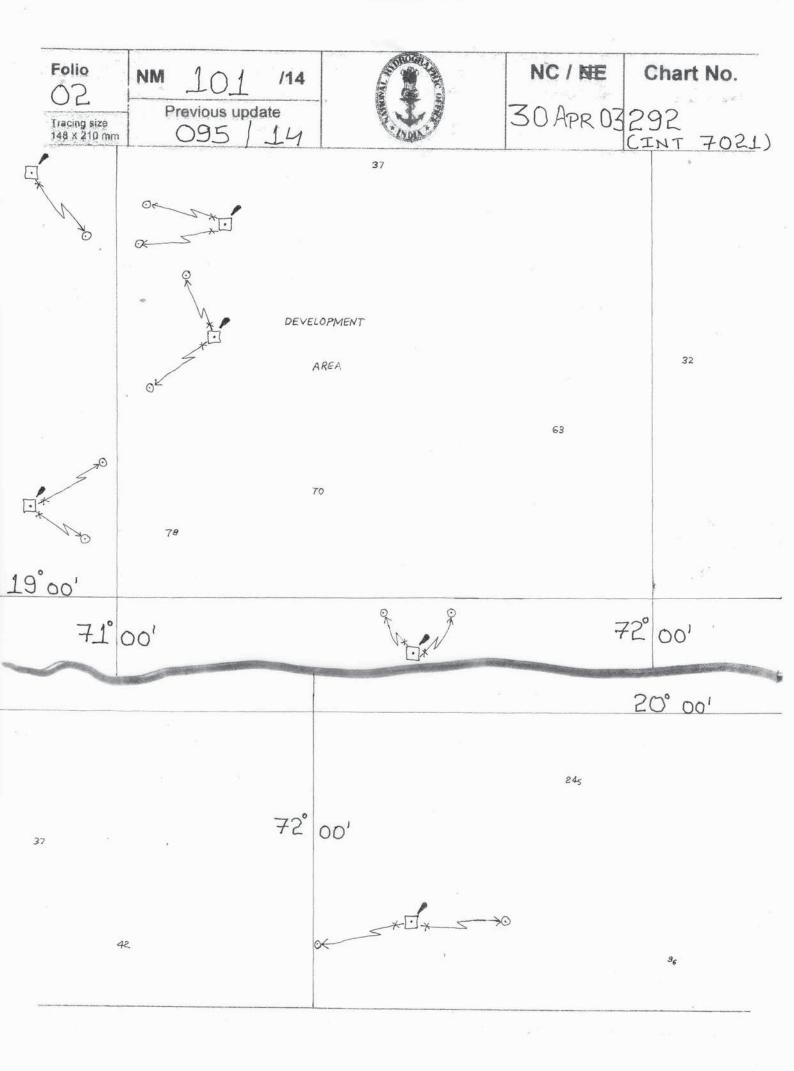
## CAUTION: TRACINGS ARE NOT TO SCALE, FOR VISUAL APPRECIATION ONLY.



35"



NC / NE Chart No. Folio NM 104 /14 31 01 Nov 76 Previous update Tracing size 083/14 148 X 210 mm 22° 001 728 > AMILIDO Off :6:Wks \* Cin lieu 64 COX'S BAZAR 756 20 WK 92° 00' Folio NC / NE Chart No. NM 114 319 15 Jun 84 Previous update Tracing size 148 X 210 mm 5401 S.M

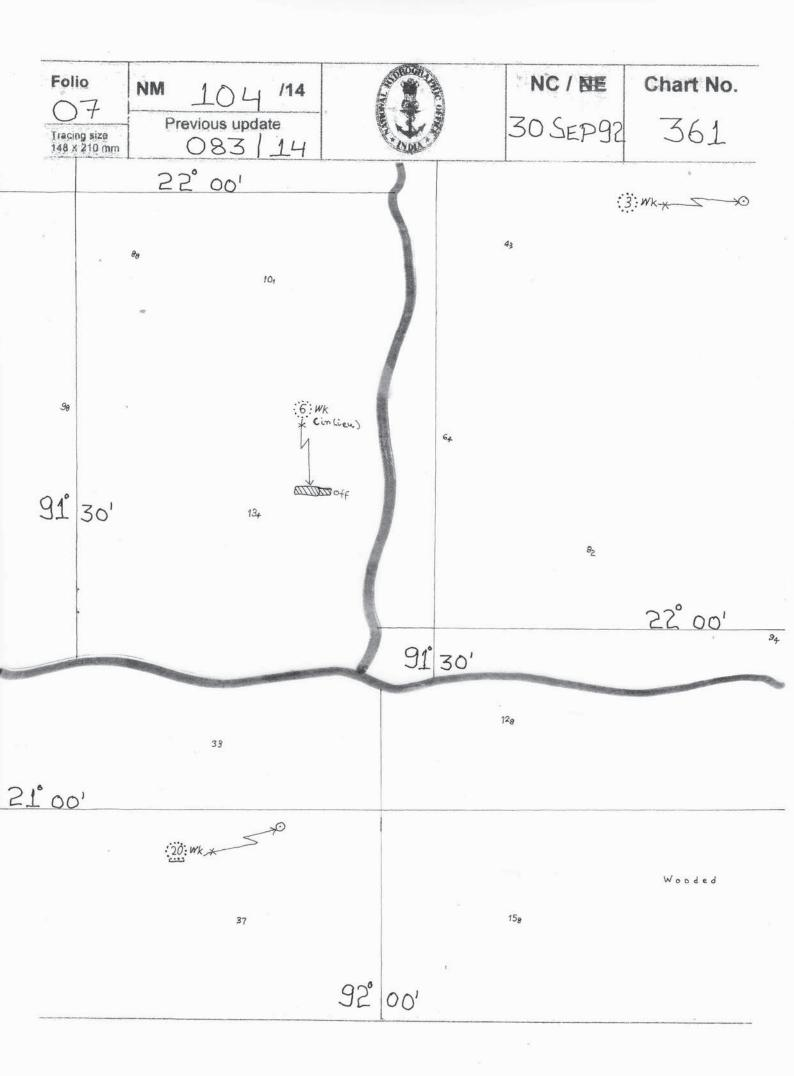
22

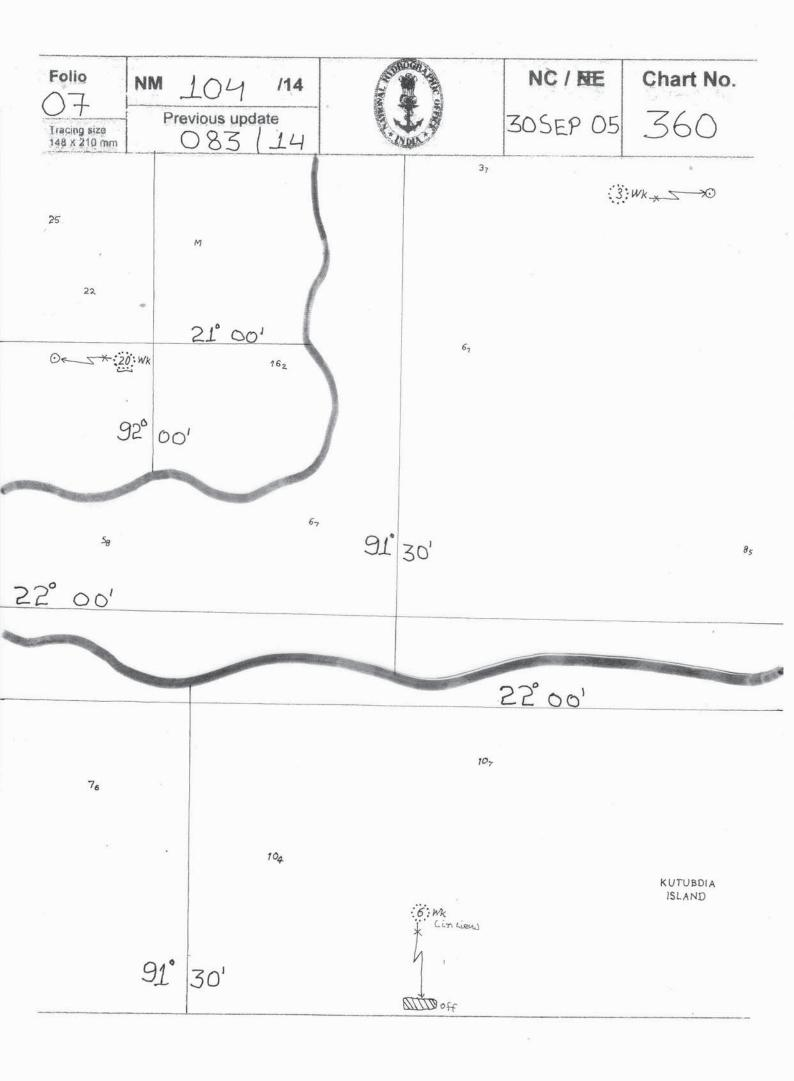
21° 00'

20: WK \* 50

255

164





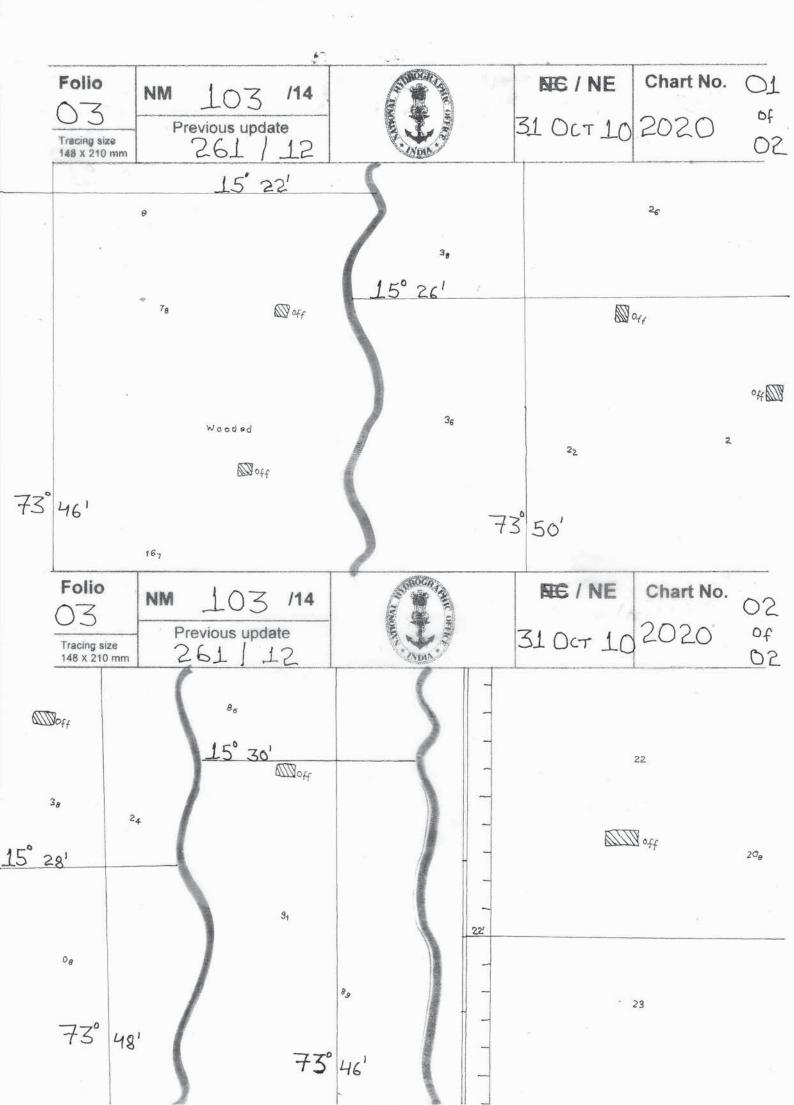


Chart No. Folio NE / NE 02 NM 103 /14 of 2022 31 MAR 11 Previous update 02 Tracing size 261 (INT 7345) 148 x 210 mm 178 1 oft Moft 25 GRANDI I. 54 166 225 73 451 Folio NC / NE Chart No. 103/14 NM Previous update 31 May 01 (INT 7346) Tracing size 034/13 148 X 210 mm 46 29

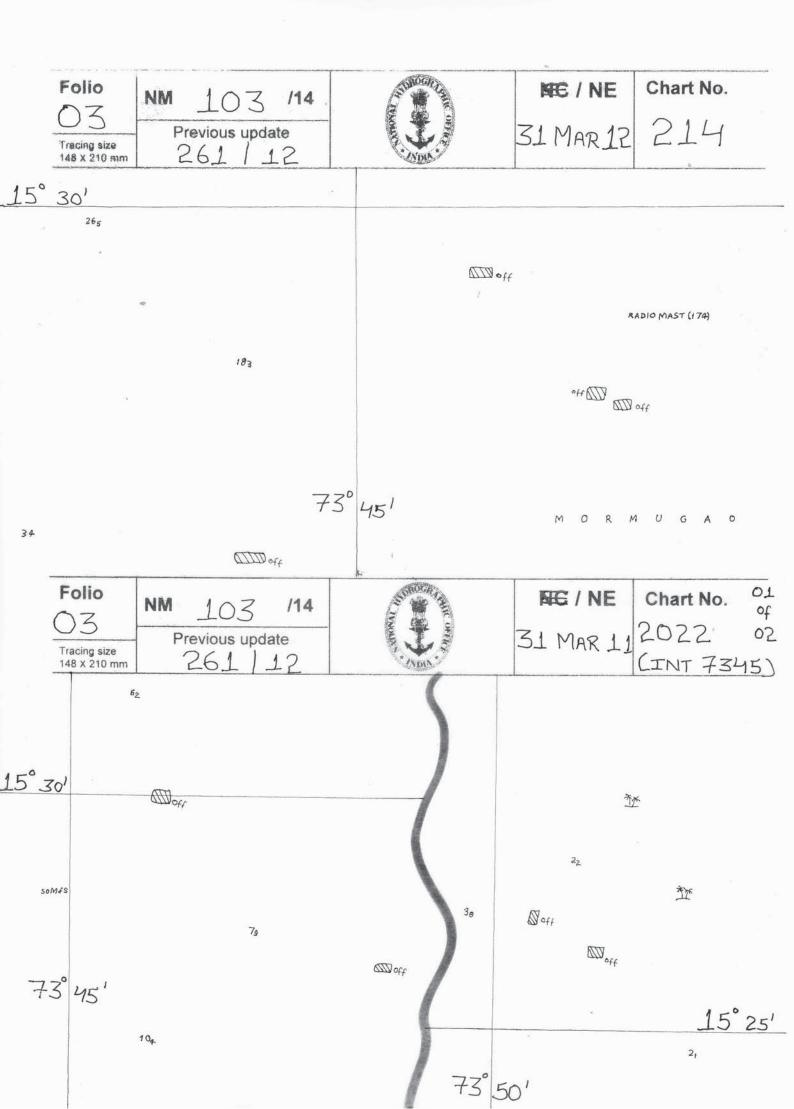
15° 26'

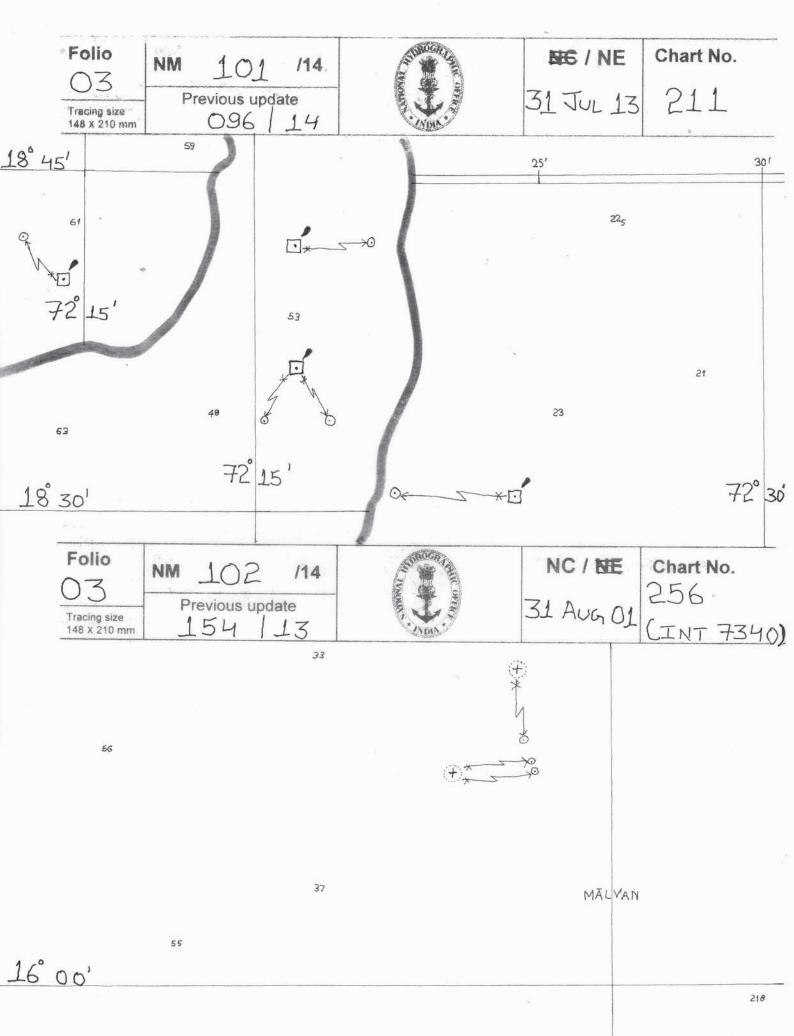
MORMUGAO

BAY

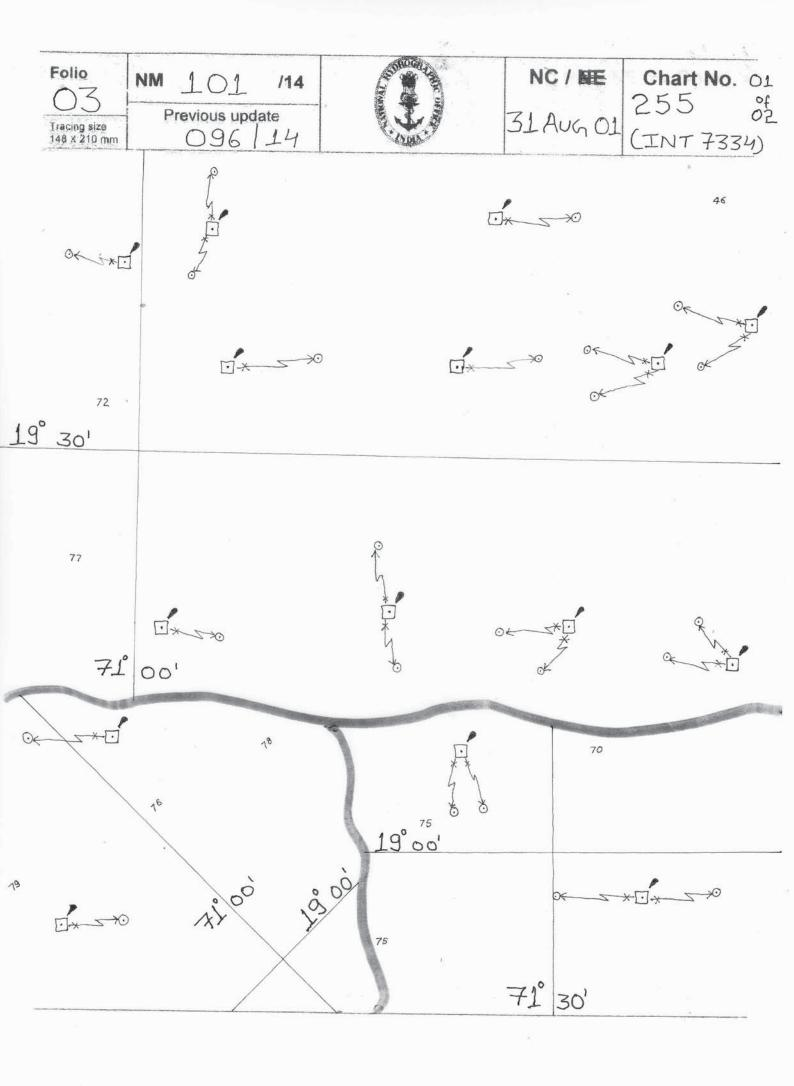
26

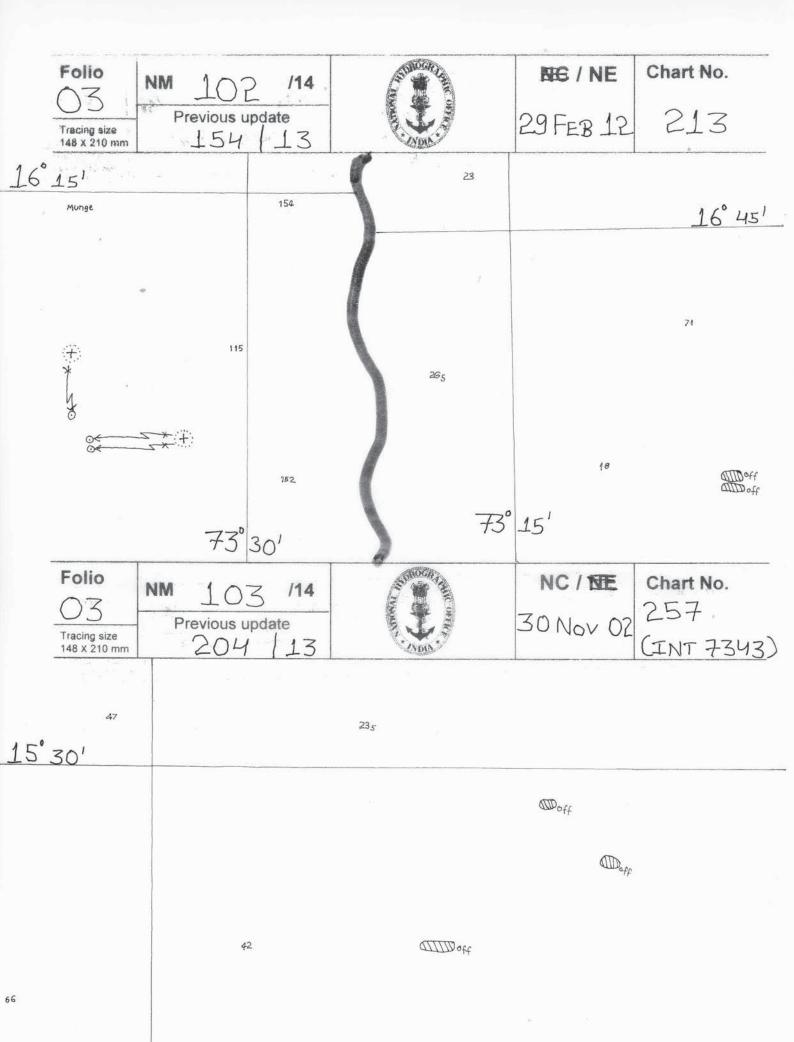
73° 50'





73° 30′





74

